

25 November 2022 Edition 24

AUSTRALIAN NOTICES TO MARINERS

Notices 963 - 1003

Published fortnightly by the Australian Hydrographic Office



Australian Notices to Mariners are the authority for correcting charts and publications published by the Australian Hydrographic Office covering Australia, Papua New Guinea, Solomon Islands, Australian Antarctic Territory and Timor-Leste.

Commodore S.T. DUNNE RAN Hydrographer of Australia

SECTIONS.

- I. Australian Notices to Mariners, including blocks and notes.
- II. Hydrographic Reports.

SUPPLEMENTS.

- I. Tracings
- II. Cumulative List of Australian Notices to Mariners.
- III. Cumulative List of Temporary and Preliminary Australian Notices to Mariners.
- IV. Temporary and Preliminary Notices in force.

© Commonwealth of Australia 2022

This work is copyright. Apart from any use permitted under the Copyright Act 1968, no part may be reproduced by any process, adapted, communicated or commercially exploited without prior written permission from The Commonwealth represented by the Australian Hydrographic Office.

IMPORTANT NOTICE

This edition of Notices to Mariners includes all significant information affecting AHO products which the AHO has become aware of since the last edition. All reasonable efforts have been made to ensure the accuracy and completeness of the information, including third party information, on which these updates are based. The AHO regards third parties from which it receives information as reliable, however the AHO cannot verify all such information and errors may therefore exist. The AHO does not accept liability for errors in third party information.

GENERAL INSTRUCTIONS

The substance of these notices should be inserted on the charts affected.

Bearings are referred to the true compass and are reckoned clockwise from North; those relating to lights are given as seen by an observer from seaward.

Positions quoted in notices relate to WGS84 which is the horizontal datum for all charts produced by the Australian Hydrographic Office.

The range quoted for a light is its nominal range.

Depths are with reference to the chart datum of each chart. Heights are above mean high water springs or mean higher high water, as appropriate.

The capital letter (P) or (T) after the number of any notice denotes a preliminary or temporary notice respectively, which are contained separately at the end of the permanent notices.

REPORTING OF DANGERS

Mariners are particularly requested to notify the AUSTRALIAN HYDROGRAPHIC OFFICE, Locked Bag 8801 Wollongong, NSW 2500 (Fax 02-4223 6599, e-mail **datacentre@hydro.gov.au** or, alternatively by filling in and submitting the **Hydrographic Notes** forms located on the web site – www.hydro.gov.au), immediately on the discovery of new dangers or suspected dangers to navigation. For changes or defects in aids to navigation notify AusSAR (Fax 02-6230 6868 or email rccaus@amsa.gov.au).

AUTHORISED USE

Copies of Australian notices are available free of charge from the Australian Hydrographic Office (AHO) website (www.hydro.gov.au) and through the eNotices (email) service (www.hydro.gov.au/enotices/enotices.htm).

Individual Notices may be copied for the purpose of inserting Notice substance on official charts and publications. Paper copies may be printed by chart agents and distributed to customers on a cost recovery basis. Participating chart agents are listed on the AHO website as providing a 'Paper Notices to Mariners' service (www.hydro.gov.au/webapps/jsp/agents/agents-list.jsp). Copies of the notices may not be sold for profit without prior written agreement.

NUMERICAL INDEX OF NOTICES TO MARINERS

Edition No 24

Notices	Aus Chart, INT Chart, ENC Cell, AHP, BA Pubs
963	Aus 195, 720, 721
964	Aus 72, SLB 102
965	Aus 489, 807, 808
966	Aus 4602, 4604, INT 602, 604
967	Aus 817
968	Aus 236
969	Aus 236, 814, 815
970	PNG 680
971	Aus 20, 309
972	Aus 309
973	Aus 4060, 4603, INT 60, 603
974	Aus 50, 324
975	Aus 115
976	Aus 324
977	Aus 117
978	Aus 112, 754
979	Aus 81
980	Aus 74, 331
981	Aus 778
982	Aus 140
983	Aus 487, 800
984(T)	Aus 237
985(T)	Aus 242
986(T)	Aus 245
987(T)	Aus 245, 246
988(T)	Aus 236
989(T)	Aus 236
990(T)	Aus 236
991(T)	Aus 236
992(T)	Aus 236
993(T)	Aus 37, 40, 41, 50, 314, 317, 319, 320, 322, 323, 324, 325, 326, 728, 729, 730, 732, 733, 4722, INT 722
994(T)	Aus 754
995(T)	Aus 328, 742
996(T)	Aus 327, 742
997(T)	Aus 328, 329, 4723, INT 723
998(T)	Aus 777, 778
999(T)	Aus 343, 346, 485, 776, 4709, INT 709
1000(T)	Aus 143, 144
1001(T)	Aus 143
1002(T)	Aus 487, 799
1003(T)	Aus 163

NUMERICAL INDEX OF CHARTS AFFECTED

Edition No 24

Aus Chart Notices Aus 20 971 Aus 37 993(T) Aus 40 993(T) Aus 41 993(T) Aus 50 974, 993(T)
Aus 37 993(T) Aus 40 993(T) Aus 41 993(T)
Aus 40 993(T) Aus 41 993(T)
Aus 41 993(T)
Aus 30 974, 993(1)
Aus 72 964 Aus 74 980
Aus 74 980 Aus 81 979
Aus 140 982 Aus 143 1000(T), 1001(T)
Aus 163 1003(T) Aus 195 963
,,(),(),
991(T), 992(T) Aus 237 984(T)
\ \ \ \ \ \ \ \ \ \ \ \ \ \ \ \ \ \ \
Aus 246 987(T) Aus 309 971, 972
, -
Aus 314 993(T) Aus 317 993(T)
Aus 319 993(T)
Aus 320 993(T)
Aus 322 993(T)
Aus 323 993(T)
Aus 324 974, 976, 993(T)
Aus 325 993(T)
Aus 326 993(T)
Aus 327 996(T)
Aus 328 995(T), 997(T)
Aus 329 997(T)
Aus 331 980
Aus 343 999(T)
Aus 346 999(T)
Aus 485 999(T)
Aus 487 983, 1002(T)
Aus 489 965
Aus 720 963
Aus 721 963
Aus 728 993(T)
Aus 729 993(T)
Aus 730 993(T)
Aus 732 993(T)
Aus 733 993(T)
Aus 742 995(T), 996(T)
Aus 754 978, 994(T)
Aus 776 999(T)
Aus 777 998(T)
Aus 778 981, 998(T)
Aus 799 1002(T)
Aus 800 983

Aus Chart	Notices
Aus 807	965
Aus 808	965
Aus 814	969
Aus 815	969
Aus 817	967
Aus 4060	973
Aus 4602	966
Aus 4603	973
Aus 4604	966
Aus 4709	999(T)
Aus 4722	993(T)
Aus 4723	997(T)
PNG 680	970
SLB 102	964

INT Chart	Notices
INT 60	973
INT 602	966
INT 603	973
INT 604	966
INT 709	999(T)
INT 722	993(T)
INT 723	997(T)

AUSTRALIA - Products - New Charts, New Editions, Withdrawn Charts 963

Australian Hydrographic Office, UKHO

New Charts

Title and Geographical limits **Publication Date** Chart Scale Remarks

NIL

New Electronic Navigation Chart (Aus ENC)

Cell Name Title Publication Date Remarks

The area covered by this AU5BNE02 Australia - Queensland - Brisbane (Moreton Bay 24 November 2022 Entrance to Main Channel)

new cell was previously within ENC cell AU5BNE01 which has been split into a southern and northern section to create two cells.

New Editions and Withdrawn Charts

Title Publication Date Chart Scale Remarks

Aus 720 Australia - North Coast - Northern 1:150 000 25 November 2022 New edition with general (Edition 2) Territory - Van Diemen Gulf

updating throughout; including new bathymetric

data.

Chart Aus 720 Edition 1 dated 31 August 2001 is now superseded and must be withdrawn from

use.

Aus 721 Australia - North Coast - Northern 1:150 000 25 November 2022 New edition with general

(Edition 4) Territory - Port Essington to Snake Bay updating throughout;

including new bathymetric

data.

Chart Aus 721 Edition 3 dated 30 May 2003 is now superseded and must be withdrawn from

use.

Australia - East Coast - New South 1:25 000 New edition with general Aus 195 25 November 2022

Wales - Approaches to Port Kembla updating throughout; (Edition 6)

including new bathymetric

data.

Chart Aus 195 Edition 5 dated 26 November 2021 is now superseded and must be withdrawn from

use.

Admiralty publication

NP No Date Remarks Title

The 2nd Edition (2021) NP281(2) ADMIRALTY List of Radio Signals. Maritime Radio 24/11/2022

Stations The Americas, Far East and Oceania

Volume 1(2) 3rd Edition (2022).

is cancelled

Chart permanently withdrawn

Charts listed above as withdrawn no longer meet chart carriage requirements and should be marked as "superseded" and replaced with the new chart/ new edition listed prior to passage through the area covered by the new chart.

When placing orders with a chart agent between notice of forthcoming edition and its publication, mariners should advise whether their order pertains to the current edition or the new edition.

For further details refer to the AHO website at www.hydro.gov.au for new edition and new chart stock arrival information.

25 November 2022 5

964 AUSTRALIA - Products - New Charts and New Editions to be published shortly

Australian Hydrographic Office

New Charts to be published shortly

Chart Title Scale Remarks

NIL

New Electronic Navigation Chart (Aus ENC) to be published shortly

Cell Name Remarks

NIL

New Editions to be published shortly

Chart Title Scale Remarks

SLB 102 South Pacific Ocean - Solomon Islands - Plans in the New New edition with general

Georgia Group updating throughout;

including new Plans:

Blackett Strait bathymetric data and 1:50 000 Gizo Harbour and Approaches infrastructure in Port 1:25 000

Port Noro 1:20 000 Noro.

Ringgi Cove 1:15 000 Lever Harbour 1:7 500

Charts to be withdrawn without replacement 9 December 2022

Chart Scale Remarks 26 August 2011

Aus 72 Australia - West Coast - Western Australia - Plans in Western

Australia (Sheet 3) **Edition 1**

Plans: Paper chart rationalisation.

Norwegian Bay and Point Cloates 1:50 000 Mauds Landing 1:37 500 Point Murat Wharf 1:12 500

Exmouth Boat Harbour 1:10 000

965 AUSTRALIA - NEW SOUTH WALES - Cape St George - Depth

HMAS Leeuwin

Aus 489 [709/2022]

Delete depth, 73m, and legend, ED 35° 10'.8 S 150° 48'.4 E

Aus 807 [551/2022]

35° 10'.8 S Delete depth, 73m, and enclosing contour and legend, ED 150° 48'.4 E

Aus 808 [710/2022]

Delete depth, 73m, and enclosing contour and legend, ED 35° 10'.8 S 150° 48'.4 E

25 November 2022 6

966 PACIFIC OCEAN - Nouvelle Caledonie to Viti Levu - Submarine cables UKHO

Aus 4602 (INT 602) [712/2022]		
Insert submarine cable, between	18° 10'.0 S	178° 28'.1 E
,	18° 21'.9 S	178° 26'.6 E
	18° 30'.2 S	178° 22'.1 E
	18° 47'.6 S	178° 03'.0 E
	18° 54'.7 S	177° 49'.6 E
	18° 59'.1 S	177° 14'.2 E
	19° 08'.4 S	177° 01'.9 E
	19° 13'.7 S 19° 24'.7 S	176° 35'.0 E 176° 09'.0 E
	19° 29'.4 S	175° 42'.5 E
	19° 38'.8 S	175° 08'.6 E
	19° 43'.1 S	174° 30'.2 E
	19° 58'.3 S	173° 41'.2 E
	19° 56'.1 S	173° 28'.3 E
	20° 00'.2 S	172° 30'.9 E
	19° 58'.5 S	172° 05'.0 E
	20° 33'.6 S	170° 36'.7 E
	20° 37'.5 S 20° 45'.4 S	170° 14'.3 E 169° 54'.6 E
	20° 50'.2 S	169° 02'.8 E
	20° 48'.3 S	168° 41'.7 E
	20° 57'.4 S	167° 50'.2 E
	21° 02′.9 S	167° 39'.2 E
	21° 10'.5 S	167° 34'.4 E
	21° 18'.5 S	167° 23'.9 E
	21° 33'.6 S	167° 30'.2 E
	22° 17'.9 S 22° 24'.9 S	167° 08'.5 E 166° 55'.7 E
	22° 42'.7 S	167° 18'.4 E
	22° 40'.1 S	167° 26'.0 E
submarine cable, between	21° 02'.9 S	167° 39'.2 E
,	20° 55'.1 S	167° 30'.0 E
	20° 51'.7 S	167° 22'.3 E
	20° 54'.0 S	167° 17'.5 E
submarine cable, between	21° 33'.6 S	167° 30'.2 E
	21° 36'.2 S	167° 34'.9 E
submarine cable, between	21° 33'.5 S 22° 18'.9 S	167° 51'.5 E 167° 06'.3 E
Submanne cable, between	22° 11'.0 S	167° 00'.3 E
	22° 10'.1 S	166° 58'.6 E
submarine cable, between	22° 24'.9 S	166° 55′.7 E
	22° 21'.7 S	166° 32'.7 E
	22° 19'.6 S	166° 26'.3 E
	22° 17'.8 S	166° 24'.6 E
submarine cable, between	22° 16'.1 S 22° 16'.7 S	166° 24'.8 E 166° 34'.6 E
Submanne cable, between	22° 17'.7 S	166° 33'.7 E
	22° 19'.0 S	166° 30'.3 E
	22° 20'.8 S	166° 29'.5 E
Aus 4604 (INT 604) [NE 30/9/2022]	400 401 0 0	4700 001 4 5
Insert submarine cable, between	18° 10'.0 S 18° 21'.9 S	178° 28'.1 E
	16 21.95 18° 30'.2 S	178° 26'.6 E 178° 22'.1 E
	18° 47'.6 S	178° 03'.0 E
	18° 54'.7 S	177° 49'.6 E
	18° 59'.1 S	177° 14'.2 E
	19° 08'.4 S	177° 01'.9 E
	19° 13'.7 S	176° 35'.0 E
	19° 24'.7 S	176° 09'.0 E
	19° 29'.4 S 19° 38'.8 S	175° 42'.5 E 175° 08'.6 E
	19° 38'.8 S 19° 43'.1 S	175° 08'.6 E 174° 30'.2 E
	19° 58'.3 S	174 30.2 E 173° 41'.2 E
	19° 56'.1 S	173° 28'.3 E
	20° 00'.2 S	172° 30'.9 E

966 PACIFIC OCEAN - Nouvelle Caledonie to Viti Levu - Submarine cables		
	19° 58'.5 S	172° 05'.0 E
	20° 33'.6 S	170° 36'.7 E
	20° 37'.5 S	170° 14'.3 E
	20° 45′.4 S	169° 54'.6 E
	20° 50'.2 S	169° 02'.8 E
	20° 48'.3 S	168° 41'.7 E
	20° 57'.4 S	167° 50'.2 E
	21° 00'.0 S	167° 45'.0 E
submarine cable, between	21° 00'.0 S	167° 35'.8 E
	20° 55′.1 S	167° 30'.0 E
	20° 51'.7 S	167° 22'.3 E
	20° 54'.0 S	167° 17'.5 E
967 AUSTRALIA - QUEENSLAND - Hook Point - Depths Maritime Safety Queensland		
Aus 817 [770/2022]		
Insert accompanying block	25° 47'.1 S	153° 09'.7 E
968 AUSTRALIA - QUEENSLAND - Moreton Bay - Scarborough - Navaids Maritime Safety Queensland Notice 493/2022		
Aus 236 [NE 28/10/2022]		
Replace light buoy with light beacon, <i>Fl.G.4s No7</i> , with starboard lateral topmark	27° 11'.6 S	153° 06'.2 E

969 AUSTRALIA - QUEENSLAND - Moreton Bay - North West Channel - Depths Port of Brisbane Pty Ltd

	·		
Aus 236 [9		200 401 70 0	4500 441 04 5
Insert	depth, 24 ₁ m	26° 48'.78 S	153° 11'.61 E
	depth, 11 ₉ m	26° 51'.68 S	153° 09'.10 E
	depth, 13 ₅ m	26° 53'.50 S	153° 10'.10 E
	depth, 12₄m	26° 54'.14 S	153° 10'.46 E
	depth, <i>12₅m</i>	26° 59'.62 S	153° 13'.93 E
	depth, <i>15₂m</i>	27° 00'.33 S	153° 14'.44 E
	depth, <i>15₅m</i>	27° 00'.75 S	153° 14'.82 E
	accompanying block	27° 04'.0 S	153° 18'.0 E
Replace	depth, 16m, with depth, 15 ₇ m	26° 48'.0 S	153° 11'.4 E
	depth, 20m, with depth, 19 ₆ m	26° 48'.6 S	153° 11'.9 E
	depth, 13 ₅ m, with depth, 13 ₂ m	26° 53'.8 S	153° 10'.5 E
	depth, 13 ₂ m, with depth, 12 ₈ m	26° 55'.0 S	153° 11'.4 E
	depth, 11 ₁ m, with depth, 10 ₈ m	26° 55'.8 S	153° 11'.8 E
	depth, 11 ₃ m, with depth, 11 ₁ m	26° 56'.8 S	153° 12'.4 E
	depth, 14 ₅ m, with depth, 14 ₃ m	27° 00'.7 S	153° 14'.2 E
	depth, 15m, with depth, 14 ₈ m	27° 00'.9 S	153° 14'.5 E
Delete	depth, 20₄m	26° 49'.0 S	153° 11'.4 E
	depth, 12m	26° 51'.5 S	153° 09'.0 E
	depth, 12 ₃ m	26° 54'.1 S	153° 10'.2 E
	depth, 12 ₇ m	26° 54'.3 S	153° 10'.6 E
	depth, 14 ₈ m	26° 59'.4 S	153° 14'.0 E
Aug 944 [/	NE 29/10/2022]		
Insert	NE 28/10/2022] contour, between	27° 03'.36 S	153° 17'.52 E
		27° 03'.45 S	153° 17'.66 E
		27° 04'.32 S	153° 17'.83 E
	depth, 12 ₅ m	26° 59'.62 S	153° 13'.93 E
Replace	depth, 11_1 m, with depth, 10_8 m	26° 55'.8 S	153° 11'.8 E
Delete	contour, between	27° 03'.4 S	153° 17'.5 E
	,	27° 04'.3 S	153° 17'.8 E
	depth, 10 ₃ m	27° 03'.3 S	153° 16'.7 E
	depth, 13 ₄ m	27° 03'.7 S	153° 17'.7 E
Aus 815 [/	NE 28/10/2022]		
Insert	contour, between	27° 03'.36 S	153° 17'.52 E
		27° 03'.45 S	153° 17'.66 E
	donth 11 m	27° 04'.32 S 26° 51'.68 S	153° 17'.83 E 153° 09'.10 E
	depth, 11 ₉ m	26° 59'.62 S	153° 13'.93 E
	depth, <i>12₅m</i>	20 39.02 3	155 15.95 E
Replace	depth, 16m, with depth, 15 ₇ m	26° 48'.0 S	153° 11'.4 E
	depth, 11 ₁ m, with depth, 10 ₈ m	26° 55'.8 S	153° 11'.8 E
Delete	contour, between	27° 03'.4 S	153° 17'.5 E
		27° 04'.3 S	153° 17'.8 E
	depth, 11 ₅ m	26° 52'.0 S	153° 08'.7 E
	depth, 10 ₃ m	27° 03'.3 S	153° 16'.7 E
	depth, 13 ₄ m	27° 03'.7 S	153° 17'.7 E

25 November 2022 9 PAPUA NEW GUINEA - Simpson Harbour - Wrecks

970

Land Information New Zealand PNG 680 (Simpson and Matupit Harbours) [927/2022] 4° 12'.600 S 152° 10'.097 E Insert depth, 23₈m, enclosed by danger circle with legend, Wk depth, 30_sm, enclosed by danger circle with legend, Wk 4° 13'.800 S 152° 10'.173 E 971 **AUSTRALIA - NORTHERN TERRITORY - Clarence Strait - Depths** Australian Hydrographic Office Aus 20 [814/2021] Insert accompanying block 11° 55'.5 S 131° 13'.5 E magenta legend to A1 12° 09'.9 S 131° 02'.5 E Amend Aus 309 [NE 24/6/2022] 11° 55'.5 S 131° 08'.8 E Insert accompanying block 972 **AUSTRALIA - NORTHERN TERRITORY - Shepparton Shoal - Depths HMAS** Flinders Aus 309 [971/2022] 12° 06'.6 S 129° 55'.0 E Replace depth, 15₃m, with depth, 15₈m Delete depth, 15m, and enclosing contour 12° 01'.6 S 129° 52'.5 E 973 INDONESIA - Banda Sea - Depth; rock UKHO Notice 4796/48/2022 Aus 4060 (INT 60) [902/2018] Delete rock and enclosing danger circle 4° 17'.0 S 126° 17'.0 E Aus 4603 (INT 603) [NE 30/9/2022] danger circle and legend, Shoal ED 4° 01'.0 S 126° 20'.0 E Delete 4° 17'.0 S 126° 17'.0 E rock and enclosing danger circle and legend, Reef ED 974 **AUSTRALIA - WESTERN AUSTRALIA - Broome - Depths** Kimberley Ports Authority Aus 50 [1053/2021] depth, 2₂m, with depth, 1₉m, and extend contour W to enclose 18° 00'.4 S 122° 13'.3 E Replace Delete depth, 9_om, and enclosing contour 18° 00'.8 S 122° 12'.7 E Aus 324 [17/2022] depth, 9₈m, enclosed by contour 17° 53'.85 S 122° 10'.57 E Delete 17° 53'.8 S 122° 10'.3 E depth, 10_7 m **AUSTRALIA - WESTERN AUSTRALIA - Bunbury - Depths** Southern Ports Aus 115 [261/2022] Insert accompanying block 33° 16'.0 S 115° 39'.5 E 976 **AUSTRALIA - WESTERN AUSTRALIA - Cape Bossut - Tower** Australian Hydrographic Office Aus 324 [974/2022] Delete 18° 42'.2 S 121° 37'.5 E tower

977 AUSTRALIA - WESTERN AUSTRALIA - Cockburn Sound - Depths **Fugro** Aus 117 [718/2022] Insert depth, 19om, enclosed by contour 32° 10'.219 S 115° 42'.152 E 115° 42'.196 E depth, 19_om, enclosed by contour 32° 12'.194 S depth, 19_om, enclosed by contour 32° 12'.634 S 115° 42'.546 E depth, 13₂m 32° 14'.005 S 115° 41'.699 E Delete depth, 21₄m 32° 10'.19 S 115° 42'.08 E 32° 12'.59 S 115° 42'.52 E depth, 20₁m depth, 14₄m 32° 14'.02 S 115° 41'.73 E 978 AUSTRALIA - WESTERN AUSTRALIA - Fremantle - Hall Bank - Light beacon Former Notice - 399(T)/2021 is cancelled Fremantle Ports Aus 112 [150/2022] Replace light beacon with port lateral light beacon, Fl.R.4s, with topmark 32° 01'.84 S 115° 42'.73 E Aus 754 [775/2022] 32° 01'.8 S light beacon with port lateral light beacon, Fl.R.4s, with topmark 115° 42'.7 E Replace 979 **AUSTRALIA - WESTERN AUSTRALIA - Geraldton - Buoys** Department of Transport WA Notice WA939/28/2022 Aus 81 (Geraldton) [365/2021] 114° 36'.590 E special spherical buoy without topmark 28° 45'.950 S Insert 114° 35'.020 E special spherical buoy without topmark 28° 46'.580 S AUSTRALIA - WESTERN AUSTRALIA - Shark Bay - Denham Sound - Spoil ground; depth 980 Shark Bay Salt Aus 74 [522/2022] 25° 51'.78 S 113° 15'.30 E Insert dashed line with legend, Spoil Ground, between 25° 51'.78 S 113° 15'.70 E 113° 15'.70 E 25° 51'.42 S 113° 15'.30 E 113° 15'.30 E 25° 51'.42 S 25° 51'.78 S 113° 15'.64 E 25° 51'.71 S depth, 14,m, and extend contour W to enclose Aus 331 [652/2022] depth, 14, m, and extend contour W to enclose 25° 51'.71 S 113° 15'.64 E Insert Delete depth, 15₁m 25° 51'.7 S 113° 15'.2 E 981 AUSTRALIA - SOUTH AUSTRALIA - Yarraville Shoals - Depths HydroSurvey Australia Aus 778 (Yarraville Shoals) [605/2022] Insert depth, 20₂m 33° 15'.731 S 137° 32'.573 E depth, 19₈m, enclosed by contour 33° 16'.269 S 137° 32'.410 E 33° 16'.698 S 137° 32'.355 E depth, 19om, enclosed by contour Replace depth, 20₂m, with depth, 20m, enclosed by contour 33° 16'.16 S 137° 32'.55 E depth, 20m, with depth, 19,m 33° 16'.54 S 137° 32'.47 E 33° 16'.64 S Delete 137° 32'.34 E out of position depth, 20₂m

982 AUSTRALIA - VICTORIA - Portland Harbour - Depths

Total Hydrographic

Aus 140	(Portland) [782/2021]
Incort	accompanying blool

Insert accompanying block 38° 20'.8 S 141° 37'.0 E

983 AUSTRALIA - TASMANIA - Furneaux Group - Flinders Island - Rocks westwards

Fugro

Aus 487 [9 Insert	depth, 3_3m , enclosed by danger circle with legend, R depth, 4_1m , enclosed by danger circle with legend, R	39° 40'.41 S 40° 03'.72 S	147° 41'.70 E 147° 40'.82 E
Delete	depth, 8 ₉ m	40° 04'.5 S	147° 40'.5 E
Aus 800 [/ Insert	NE 13/5/2022] depth, 3 ₃ m, enclosed by danger circle with legend, R	39° 40'.41 S	147° 41'.70 E
Replace	depth, 13_5 m, with depth, 3_3 m, enclosed by danger circle with legend, R depth, 14_4 m, with depth, 4_1 m, enclosed by danger circle with legend, R depth, 8_9 m, with depth, 4_9 m, enclosed by danger circle with legend, R	39° 52'.5 S 40° 03'.7 S 40° 04'.5 S	147° 39'.6 E 147° 40'.9 E 147° 40'.6 E
Delete	depth, 8 ₉ m	40° 04'.5 S	147° 40'.5 E

984(T)/2022 AUSTRALIA - QUEENSLAND - Brisbane River - Navaids restored

Former Notice - 883(T)/2022 is cancelled

Maritime Safety Queensland

Cancel this notice on receipt.

Chart formerly affected - Aus 237

985(T)/2022 AUSTRALIA - QUEENSLAND - Burnett River - Millaquin Reach - Wreck

Maritime Safety Queensland Notice 513(T)/2022

A wreck marked by a special light buoy, exists in position 24° 50'.67 S 152° 22'.19 E.

Mariners are advised to navigate with caution in the area.

Chart temporarily affected - Aus 242

986(T)/2022 AUSTRALIA - QUEENSLAND - Gladstone - Scientific instruments recovered

Former Notice - 744(T)/2021 is cancelled

Maritime Safety Queensland

Cancel this notice on receipt.

Chart formerly affected - Aus 245

987(T)/2022 AUSTRALIA - QUEENSLAND - Gladstone - Dredging operations; survey operations completed

Former Notice - 824(T)/2022 is cancelled

Maritime Safety Queensland

Cancel this notice on receipt.

Chart formerly affected - Aus 245 - Aus 246

988(T)/2022 AUSTRALIA - QUEENSLAND - Moreton Bay - Wellington Point - Dredging operations completed

Former Notice - 668(T)/2022 is cancelled

Maritime Safety Queensland

Cancel this notice on receipt.

Chart formerly affected - Aus 236

989(T)/2022 AUSTRALIA - QUEENSLAND - Moreton Bay - Rainbow Channel - Shoaling removed

Former Notice - 687(T)/2018 is cancelled

Maritime Safety Queensland

Cancel this notice on receipt.

Chart formerly affected - Aus 236

990(T)/2022 AUSTRALIA - QUEENSLAND - Moreton Bay - Redland Bay - Scientific instrument recovered

Former Notice - 642(T)/2021 is cancelled

Maritime Safety Queensland

Cancel this notice on receipt.

Chart formerly affected - Aus 236

991(T)/2022 AUSTRALIA - QUEENSLAND - Moreton Bay - North West Channel - Light beacon relit

Former Notice - 889(T)/2022 is cancelled

Maritime Safety Queensland

Cancel this notice on receipt.

Chart formerly affected - Aus 236

992(T)/2022 AUSTRALIA - QUEENSLAND - Moreton Bay - Spitfire Channel - Buoy

Former Notice - 887(T)/2022 is cancelled

Maritime Safety Queensland

Cancel this notice on receipt.

Chart formerly affected - Aus 236

993(T)/2022 AUSTRALIA - TIMOR SEA - WESTERN AUSTRALIA - Sahul Banks to Rowley Shoals - Survey operations Blue Ocean Marine Tech Systems

Two AUVs are conducting survey operations in an area bounded by the following positions:

18° 00'.00 S 118° 26'.40S

18° 00'.92 S 122° 12'.76S

14° 15'.40 S 125° 40'.00S

11° 38'.70 S 125° 40'.80S

11° 46'.30 S 123° 03'.20S

13° 14'.50 S 118° 24'.70S.

Mariners are advised to navigate with caution in the area.

Chart temporarily affected - Aus 37 - Aus 40 - Aus 41 - Aus 50 - Aus 314 - Aus 317 - Aus 319 - Aus 320 - Aus 322 - Aus 323 - Aus 324 - Aus 325 - Aus 326 - Aus 728 - Aus 729 - Aus 730 - Aus 732 - Aus 733 - Aus 4722 (INT 722)

994(T)/2022 AUSTRALIA - WESTERN AUSTRALIA - Alkimos Reef - Survey operations

Department of Transport WA Notice 5450/2022

Vessel *Survey 1*, with a 150m towed array, is conducting a geophysical survey in an area bounded by the coast and the following positions:

31° 36'.67 S 115° 39'.65 E

31° 38'.12 S 115° 36'.25 E

31° 39′.70 S 115° 37′.05 E

31° 37'.64 S 115° 40'.00 E.

The vessel will display appropriate lights and shapes and will monitor VHF Ch 16.

Mariners are advised to navigate with caution in the area.

Chart temporarily affected - Aus 754

995(T)/2022 AUSTRALIA - WESTERN AUSTRALIA - Barrow Island - Subsea operations northwestwards completed

Former Notice - 839(T)/2022 is cancelled

Australian Maritime Safety Authority , Sapura Energy Australia

Cancel this notice on receipt.

Chart formerly affected - Aus 328 - Aus 742

996(T)/2022 AUSTRALIA - WESTERN AUSTRALIA - Dampier Archipelago - Drill rig northwestwards

Former Notice - 704(T)/2022 is cancelled

MODU Ocean Onyx

Cancel this notice on receipt.

Chart formerly affected - Aus 327 - Aus 742

997(T)/2022 AUSTRALIA - WESTERN AUSTRALIA - Exmouth Plateau - Survey operations

Former Notice - 952(T)/2022 is cancelled

Shearwater

MV Geo Coral, with an 8334m towed array, and support vessels Mariska G and Empress are conducting survey operations in an area bounded by the following positions:

20° 24'.03 S 113° 06'.75 E 19° 59'.97 S 112° 36'.13 E 19° 20'.66 S 113° 06'.69 E 19° 13'.42 S 113° 33'.82 E 19° 29'.69 S 113° 54'.53 E 19° 54'.70 S 113° 37'.67 E.

Mariners are advised to navigate with caution in the area. 8M clearance requested.

Chart temporarily affected - Aus 328 - Aus 329 - Aus 4723 (INT 723)

998(T)/2022 AUSTRALIA - SOUTH AUSTRALIA - Two Hummock Point to Point Riley - Scientific instruments Department for Infrastructure and Transport SA Notice 41(T)/2022

Scientific instruments exist on the seabed in the following positions:

32° 46'.43 S 137° 50'.38 E 33° 14'.56 S 137° 30'.23 E 33° 44'.84 S 137° 12'.20 E 33° 53'.17 S 137° 29'.01 E.

Mariners are advised to navigate with caution in the area

Chart temporarily affected - Aus 777 - Aus 778

999(T)/2022 SOUTHERN OCEAN - Rocket launch

Former Notice - 849(T)/2022 is cancelled Southern Launch

Rocket launch activity may be conducted on a single occasion during the period 10 to 25 December 2022.

The rocket will be launched south from position 34° 56'.04 S 135° 38'.54 E.

Public notification of target launch days will be made on Southern Launch's social media channels and navigation warnings issued by JRCC Australia. On target launch days, local advisory broadcasts will be made on VHF Ch 16 and Ch 81.

Rocket components may impact the waters within an area bounded by the following positions:

40° 30'.0 S 135° 25'.0 E 40° 30'.0 S 137° 15'.0 E 37° 42'.0 S 137° 15'.0 E 35° 00'.0 S 135° 55'.0 E 35° 00'.0 S 135° 25'.0 E.

Mariners are advised to navigate with caution and keep well clear of the area.

Chart temporarily affected - Aus 343 - Aus 346 - Aus 485 - Aus 776 - Aus 4709 (INT 709)

1000(T)/2022 AUSTRALIA - VICTORIA - Port Phillip - Point Nepean - Light buoy off station Parks Victoria Notice 402(T)/2022

The special light buoy, Fl. Y.5s (38° 18'.34 S 144° 41'.23 E), is off station.

Chart temporarily affected - Aus 143 - Aus 144

1001(T)/2022 AUSTRALIA - VICTORIA - Port Phillip - Mud Islands - Light buoy removed northeastwards Ports Victoria Notice 415(T)/2022

The east cardinal light buoy, Q(3)10s (38° 13'.91 S 144° 50'.61 E), has been temporarily removed.

Chart temporarily affected - Aus 143

1002(T)/2022 AUSTRALIA - TASMANIA - Penguin - Scientific instrument northwards Marine and Safety Tasmania Notice M401(T)/2022

A scientific instrument marked by an orange buoy exists in position 41° 02'.13 S 146° 04'.89 E.

Chart temporarily affected - Aus 487 - Aus 799

1003(T)/2022 AUSTRALIA - TASMANIA - Titan Point - Drilling operations completed Former Notice - 858(T)/2022 is cancelled Marine and Safety Tasmania Notice M400(T)/2022

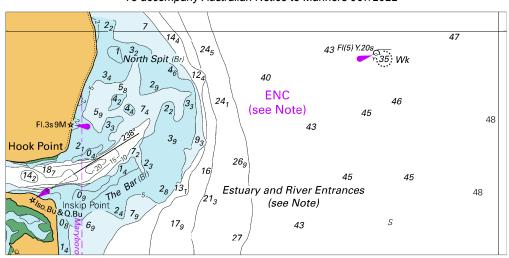
Cancel this notice on receipt.

Chart formerly affected - Aus 163

HYDROGRAPHIC REPORTS

Locality	Report	Ship/Authority	Observer
TAS- Flinders Island	Rocks		L Chamberlain

To accompany Australian Notice to Mariners 967/2022

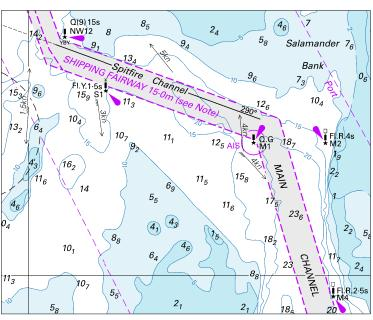


Block for chart Aus 817

© Commonwealth of Australia 2022

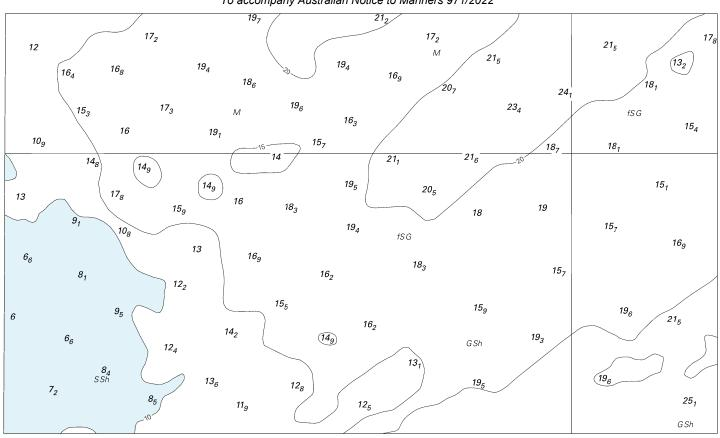
(132·4 x 64·2mm)

To accompany Australian Notice to Mariners 969/2022



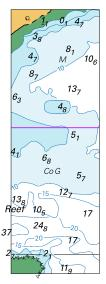
Block for chart Aus 236 (97-6 x 80-3mm) © Commonwealth of Australia 2022

To accompany Australian Notice to Mariners 971/2022



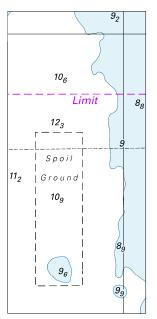
Block for chart Aus 20 © Commonwealth of Australia 2022 (188-8 x 111-0mm)

To accompany Australian Notice to Mariners 971/2022



Block for chart Aus 309 $(23.4 \times 69.7 mm)$ © Commonwealth of Australia 2022

To accompany Australian Notice to Mariners 975/2022



Block for chart Aus 115 (36.6 x 79.9mm) © Commonwealth of Australia 2022

(229·1 x 175·3mm) 16_1 157 $10_{\hat{e}}$ 112 $^{9}01$ 128 10 9_2 8 e_g © Commonwealth of Australia 2022 Gardens **Henty Park** Block for chart Aus 140 GAWLER STREET OTWAY ST PERCY