

1 March 2024 Edition 5

AUSTRALIAN NOTICES TO MARINERS

Notices 177 - 203

Published fortnightly by the Australian Hydrographic Office



Australian Notices to Mariners are the authority for correcting charts and publications published by the Australian Hydrographic Office covering Australia, Papua New Guinea, Solomon Islands, Australian Antarctic Territory and Timor-Leste.

Commodore R.L. PHILLIPS RAN Hydrographer of Australia

SECTIONS.

- I. Australian Notices to Mariners, including blocks and notes.
- II. Hydrographic Reports.

SUPPLEMENTS.

- I. Tracings
- II. Cumulative List of Australian Notices to Mariners.
- III. Cumulative List of Temporary and Preliminary Australian Notices to Mariners.
- IV. Temporary and Preliminary Notices in force.

© Commonwealth of Australia 2024

This work is copyright. Apart from any use permitted under the Copyright Act 1968, no part may be reproduced by any process, adapted, communicated or commercially exploited without prior written permission from The Commonwealth represented by the Australian Hydrographic Office.

IMPORTANT NOTICE

This edition of Notices to Mariners includes all significant information affecting AHO products which the AHO has become aware of since the last edition. All reasonable efforts have been made to ensure the accuracy and completeness of the information, including third party information, on which these updates are based. The AHO regards third parties from which it receives information as reliable, however the AHO cannot verify all such information and errors may therefore exist. The AHO does not accept liability for errors in third party information.

GENERAL INSTRUCTIONS

The substance of these notices should be inserted on the charts affected.

Bearings are referred to the true compass and are reckoned clockwise from North; those relating to lights are given as seen by an observer from seaward.

Positions quoted in notices relate to WGS84 which is the horizontal datum for all charts produced by the Australian Hydrographic Office.

The range quoted for a light is its nominal range.

Depths are with reference to the chart datum of each chart. Heights are above mean high water springs or mean higher high water, as appropriate.

The capital letter (P) or (T) after the number of any notice denotes a preliminary or temporary notice respectively, which are contained separately at the end of the permanent notices.

REPORTING OF DANGERS

Mariners are particularly requested to notify the AUSTRALIAN HYDROGRAPHIC OFFICE, Locked Bag 8801 Wollongong, NSW 2500 (e-mail **datacentre@hydro.gov.au** or, alternatively by filling in and submitting the **Hydrographic Notes** forms located on the web site – www.hydro.gov.au), immediately on the discovery of new dangers or suspected dangers to navigation. For changes or defects in aids to navigation notify AusSAR (Fax 02-6230 6868 or email rccaus@amsa.gov.au).

AUTHORISED USE

Copies of Australian notices are available free of charge from the Australian Hydrographic Office (AHO) website (www.hydro.gov.au) and through the eNotices (email) service (www.hydro.gov.au/enotices/enotices.htm).

Individual Notices may be copied for the purpose of inserting Notice substance on official charts and publications. Paper copies may be printed by chart agents and distributed to customers on a cost recovery basis. Participating chart agents are listed on the AHO website as providing a 'Paper Notices to Mariners' service (www.hydro.gov.au/webapps/jsp/agents/agents-list.jsp). Copies of the notices may not be sold for profit without prior written agreement.

NUMERICAL INDEX OF NOTICES TO MARINERS

Edition No 5

| Nations | Ave Chart INT Chart FNC Call AUD DA Duba |
|---------|--|
| Notices | Aus Chart, INT Chart, ENC Cell, AHP, BA Pubs |
| 177 | Aus 112, 116 |
| 178 | Aus 604 |
| 179 | Aus 195, 808 |
| 180 | Aus 823 |
| 181 | Aus 236 |
| 182 | Aus 319 |
| 183 | Aus 335, 755 |
| 184 | Aus 607 |
| 185 | Aus 144 |
| 186 | Aus 349, 487 |
| 187 | Aus 177 |
| 188(T) | Aus 256 |
| 189(T) | Aus 292, 293, 301, 700, 839, 841 |
| 190(T) | Aus 309, 315, 316, 318 |
| 191(T) | Aus 312 |
| 192(T) | Aus 65, 327, 328, 742 |
| 193(T) | Aus 335, 755, 4060, 4070, 4708, 4709, INT 60, 70, 708, 709 |
| 194(T) | Aus 143, 144, 155, 349, 801 |
| 195(T) | Aus 143, 157 |
| 196(T) | Aus 155 |
| 197(T) | Aus 143 |
| 198(T) | Aus 144 |
| 199(T) | Aus 801 |
| 200(T) | Aus 143, 349, 357, 487, 800, 801, 802 |
| 201(T) | Aus 171, 173, 795, 796 |
| 202(T) | Aus 790 |
| 203(T) | Aus 796, 797 |
| | · · · · |

ı

NUMERICAL INDEX OF CHARTS AFFECTED

Edition No 5

| Aus Chart | Notices |
|----------------------|--------------------------------|
| Aus 65 | 192(T) |
| Aus 112 | 177 |
| Aus 116 | 177 |
| Aus 143 | 194(T), 195(T), 197(T), 200(T) |
| Aus 144 | 185, 194(T), 198(T) |
| Aus 155 | 194(T), 196(T) |
| Aus 157 | 195(T) |
| Aus 171 | 201(T) |
| Aus 173 | 201(T) |
| Aus 177 | 187 |
| Aus 195 | 179 |
| Aus 236 | 181 |
| Aus 256 | 188(T) |
| Aus 292 | 189(T) |
| Aus 293 | 189(T) |
| Aus 301 | 189(T) |
| Aus 309 | 190(T) |
| Aus 312 | 191(T) |
| Aus 315 | 190(T) |
| Aus 316 | 190(T) |
| Aus 318 | 190(T) |
| Aus 319 | 182 |
| Aus 327 | 192(T) |
| Aus 328 | 192(T) |
| Aus 335 | 183, 193(T) |
| Aus 349 | 186, 194(T), 200(T) |
| Aus 357 | 200(T) |
| Aus 487 | 186, 200(T) |
| Aus 604 | 178 |
| Aus 607 | 184 |
| Aus 700 | 189(T) |
| Aus 742 | 192(T) |
| Aus 755 | 183, 193(T) |
| Aus 790 | 202(T) |
| Aus 795 | 201(T) |
| Aus 796 | 201(T) 201(T), 203(T) |
| Aus 797 | 203(T) |
| Aus 800 | 200(T) |
| Aus 801 | 194(T), 199(T), 200(T) |
| Aus 802 | |
| Aus 808 | 200(T) 179 |
| Aus 823 | 180 |
| Aus 839 | 189(T) |
| Aus 841 | 189(T) |
| Aus 4060 | 193(T) |
| Aus 4000 Aus 4070 | 103(T) |
| Aus 4070 Aus 4708 | 193(T) |
| Aus 4706 Aus 4709 | 193(T) |
| 743 41 UJ | 193(T) |

| INT Chart | Notices |
|-----------|---------|
| INT 60 | 193(T) |
| INT 70 | 193(T) |
| INT 708 | 193(T) |
| INT 709 | 193(T) |

177 AUSTRALIA - Products - New Charts, New Editions, Withdrawn Charts

Australian Hydrographic Office

New Charts

Chart Title and Geographical limits Scale Publication Date Remarks

NIL

New Electronic Navigation Chart (Aus ENC)

Cell Name Publication Date Remarks

NIL

New Editions and Withdrawn Charts

Chart Title Scale Publication Date Remarks

Aus 112 Australia - West Coast - Western 1:37 500 1 March 2024 New edition with general (Edition 7) Australia - Approaches to Fremantle updating throughout;

including changes to vessel movements to and from the port of Fremantle. Chart Aus 112 Edition 6 dated 28 June 2019 is now superseded and must be withdrawn from

use.

Aus 116 Australia - South West Coast - Plans in 1 March 2024 New edition with general

(Edition 8) Western Australia - West and South

Port Geographe Marina

Coast Plans: Flinders Bay 1:50 000 Warnbro Sound 1:37 500 Hamelin Bay 1:25 000 Mary Ann Haven 1:20 000 Entrance to Mandurah Estuary 1:15 000 Starvation Boat Harbour 1:15 000

updating throughout; including new bathymetric data for the Flinders Bay and Hamelin Bay plans. Chart Aus 116 Edition 7 dated 18 March 2022 is now superseded and must be withdrawn from

use.

Chart permanently withdrawn

Charts listed above as withdrawn no longer meet chart carriage requirements and should be marked as "superseded" and replaced with the new chart/ new edition listed prior to passage through the area covered by the new chart.

1:12 500

When placing orders with a chart agent between notice of forthcoming edition and its publication, mariners should advise whether their order pertains to the current edition or the new edition.

For further details refer to the AHO website at www.hydro.gov.au for new edition and new chart stock arrival information.

178 AUSTRALIA - Products - New Charts and New Editions to be published shortly Australian Hydrographic Office

NIL

New Charts to be published shortly

Scale Remarks Chart Title

New Editions to be published shortly

Chart Scale Remarks

1:100 000 Aus 604 Southern Ocean - Macquarie Island and Approaches New edition with general

updating throughout;

Hasselborough and Buckles Bays 1:15 000 including new bathymetric data.

179 AUSTRALIA - NEW SOUTH WALES - Port Kembla - Depths; wreck

Port Authority of New South Wales

Aus 195 [86/2023]

depth, 25m, enclosed danger circle with magenta legend, Historic Wk 34° 26'.683 S 150° 55'.560 E Insert

(see Note)

depth, 26_om 34° 26'.912 S 150° 55'.444 E

depth, 28₅m, with depth, 29₄m 34° 26'.66 S 150° 55'.65 E Replace

Delete depth, 24m, and enclosing danger circle with legend, Wk 34° 26'.67 S 150° 55'.54 E

Aus 808 [138/2024]

34° 26'.7 S wreck depth, 24m, with wreck depth, 25m 150° 55'.6 E Replace

legend, Wk, with magenta legend, Historic Wk (see Note) 34° 26'.7 S 150° 55'.9 E

180 AUSTRALIA - QUEENSLAND - Hay Point - Light beacon; navline

UKHO

Aus 823 [NE 24/11/2023]

light beacon to Dir Iso.WRG & FI.G 21° 17'.3 S 149° 17'.9 E Amend

Delete continuous line and legend, Dir 243°, emanating from light beacon 21° 17'.3 S 149° 17'.9 E

AUSTRALIA - QUEENSLAND - Moreton Bay - Spitfire Channel - Virtual AIS 181

Maritime Safety Queensland Notice 73/2024

Aus 236 [999/2023]

Insert starboard lateral virtual AIS 27° 03'.37 S 153° 16'.26 E

port lateral virtual AIS 27° 04'.79 S 153° 18'.08 E

182 AUSTRALIA - WESTERN AUSTRALIA - Goeree Shoal - Scientific instrument southeastwards

Shell Australia

Aus 319 [141/2024]

special pillar light buoy, FI(5)Y.20s, without topmark 12° 55'.74 S 124° 26'.17 E

183 AUSTRALIA - WESTERN AUSTRALIA - Naturaliste Reefs - Fish aggregating device westwards

Department of Primary Industries and Regional Development WA

Aus 335 [1045/2023]

Insert 33° 12'.0 S 114° 47'.0 F accompanying block

Aus 755 [1045/2023]

accompanying block 33° 12'.0 S 114° 56'.0 E Insert

184 INDIAN OCEAN - Cocos (Keeling) Islands - South Keeling Islands - Port Refuge - Depth

Teekay Shipping

Aus 607 [148/2024]

depth, 6₇m, with depth, 5₆m 12° 05'.85 S 96° 51'.97 E Replace

185 AUSTRALIA - VICTORIA - Port Phillip - South Channel - Wreck

Australian Hydrographic Office

Aus 144 [966/2023]

Replace legend, Wk, with magenta legend, Historic Wk (see Note) 38° 17'.40 S 144° 40'.94 E

186 AUSTRALIA - TASMANIA - King Island - Depths

Department of Defence

Aus 349 [969/2023]

 Insert
 accompanying ZOC diagram accompanying block
 38° 21'.5 S accompanying block
 143° 48'.0 E accompanying block

Aus 487 [969/2023]

Insert accompanying block 39° 38'.0 S 144° 00'.0 E

187 AUSTRALIA - TASMANIA - Macquarie Harbour - Scientific instrument

Marine and Safety Tasmania Notice M90(T)/2024

Aus 177 [103/2024]

Insert special pillar light buoy, Fl. Y.5s, without topmark 42° 14'.95 S 145° 19'.51 E

188(T)/2024 AUSTRALIA - QUEENSLAND - Townsville - Light beacon removed

Former Notice - 16(T)/2024 is cancelled

Maritime Safety Queensland Notice 80(T)/2024

The port lateral light beacon, Q.R (19° 14'.57 S 146° 50'.12 E), has been removed; a port lateral virtual AIS exists in situ.

Chart temporarily affected - Aus 256

189(T)/2024 AUSTRALIA - TORRES STRAIT - Great North East Channel to Adolphus Channel - Survey operations northwards completed

Former Notice - 938(T)/2023 is cancelled

Precision Hydrographic Services

Cancel this notice on receipt.

Chart formerly affected - Aus 292 - Aus 293 - Aus 301 - Aus 700 - Aus 839 - Aus 841

AUSTRALIA - NORTHERN TERRITORY - Timor Sea - Survey operations completed 190(T)/2024

Former Notice - 20(T)/2024 is cancelled Australian Maritime Safety Authority, INPEX

Cancel this notice on receipt.

Chart formerly affected - Aus 309 - Aus 315 - Aus 316 - Aus 318

191(T)/2024 AUSTRALIA - TIMOR SEA - Sahul Banks - Survey operations

Santos

On or about 12 March 2024, vessel MMA Prestige and a ROV will be conducting survey operations in an area bounded by the following positions:

11° 07'.10 S 126° 33'.18 E 11° 08'.15 S 126° 41'.28 E

10° 59'.70 S 126° 42'.77 E

11° 01'.02 S 126° 33'.32 E.

Mariners are advised to keep well clear and to navigate with caution in the area.

Chart temporarily affected - Aus 312

AUSTRALIA - WESTERN AUSTRALIA - Barrow Island - Subsea operations northwestwards 192(T)/2024

Former Notice - 160(T)/2024 is cancelled

DOF Management

Vessel Skandi Hercules is conducting subsea operations in the vicinity of position 19° 48'.8 S 114° 36'.5 E and in an area bounded by the following positions:

20° 29'.35 S 114° 53'.63 E

20° 40'.20 S 115° 21'.10 E

20° 39'.20 S 115° 21'.30 E

20° 28'.95 S 114° 53'.79 E.

Mariners are advised to navigate with caution in the area.

Chart temporarily affected - Aus 65 - Aus 327 - Aus 328 - Aus 742

AUSTRALIA - WESTERN AUSTRALIA - Cape Naturaliste - Light altered 193(T)/2024

Australian Maritime Safety Authority Temporary ATH 2/2024

The light, FI(2)10s 123m 26M (33° 32'.24 S 115° 01'.12 E), has been altered to FI.10s 123m 21M.

Chart temporarily affected - Aus 335 - Aus 755 - Aus 4060 (INT 60) - Aus 4070 (INT 70) - Aus 4708 (INT 708) - Aus 4709 (INT 709)

194(T)/2024 AUSTRALIA - VICTORIA - Port Phillip - Survey operations completed

Former Notice - 173(T)/2024 is cancelled

Ports Victoria Notice 91(T)/2024

Cancel this notice on receipt.

Chart formerly affected - Aus 143 - Aus 144 - Aus 155 - Aus 349 - Aus 801

195(T)/2024 AUSTRALIA - VICTORIA - Port Phillip - Point Richards - Light beacon relit

Former Notice - 39(T)/2024 is cancelled

Parks Victoria Notice 75/2024

Cancel this notice on receipt.

Chart formerly affected - Aus 143 - Aus 157

196(T)/2024 AUSTRALIA - VICTORIA - Port Phillip - Hobsons Bay - Light relit

Former Notice - 127(T)/2024 is cancelled

Parks Victoria Notice 69(T)/2024

Cancel this notice on receipt.

Chart formerly affected - Aus 155

197(T)/2024 AUSTRALIA - VICTORIA - Port Phillip - Chelsea - Beacon destroyed

Former Notice - 1032(T)/2021 is cancelled Parks Victoria Notice 333(T)/2021, 79/2024

The special beacon (38° 03'.47 S 145° 06'.74 E) has been destroyed; a special conical buoy exists in situ.

Chart temporarily affected - Aus 143

198(T)/2024 AUSTRALIA - VICTORIA - Port Phillip - Lonsdale Bay - Light beacon unlit

Parks Victoria Notice 92(T)/2024

The special light beacon, Fl. Y.5s (38° 16'.60 S 144° 37'.62 E), is unlit.

Mariners are advised to navigate with caution in the area.

Chart temporarily affected - Aus 144

199(T)/2024 AUSTRALIA - VICTORIA - Venus Bay - Scientific instrument recovered

Former Notice - 1047(T)/2022 is cancelled Safe Transport Victoria Notice 78/2024

Cancel this notice on receipt.

Chart formerly affected - Aus 801

AUSTRALIA - BASS STRAIT - Survey operations 200(T)/2024

Former Notice - 131(T)/2024 is cancelled

EGS Survey Pty Ltd , Australian Maritime Safety Authority Auscoast Warning 72/2024, Safe Transport Victoria Notice 68(T)/2024

MV Samson Explorer is conducting survey operations, with a 900m towed array, in an area bound by the following positions:

39° 49'.58 S 142° 57'.37 E 38° 40'.89 S 144° 27'.27 E 39° 42'.27 S 146° 30'.47 E 39° 39'.49 S 148° 59'.09 E 39° 10'.04 S 148° 53'.17 E 39° 20'.84 S 146° 43'.38 E 38° 20'.45 S 144° 19'.71 E 39° 39'.63 S 142° 48'.16 E.

The vessel will display appropriate lights and shapes and monitor VHF Ch 16.

A 500m exclusion zone exists around the vessel.

Mariners are advised to navigate with caution in the area.

Chart temporarily affected - Aus 143 - Aus 349 - Aus 357 - Aus 487 - Aus 800 - Aus 801 - Aus 802

201(T)/2024 AUSTRALIA - TASMANIA - Hobart to Storm Bay - Survey operations

Precision Hydrographic Services

MV Outer Limit, with a 100m towed array, is conducting survey operations between the following positions;

42° 52'.90 S 147° 20'.59 E 42° 54'.77 S 147° 22'.95 E 43° 01'.94 S 147° 22'.11 E 43° 12'.10 S 147° 32'.33 E.

The vessel will display appropriate lights and shapes.

Mariners are advised to navigate with caution in the area.

Chart temporarily affected - Aus 171 - Aus 173 - Aus 795 - Aus 796

202(T)/2024 AUSTRALIA - TASMANIA - Perkins Island to Rocky Cape - Scientific instruments recovered

Former Notice - 780(T)/2023 is cancelled

Marine and Safety Tasmania Notice M75(T)/2024

Cancel this notice on receipt.

Chart formerly affected - Aus 790

203(T)/2024 AUSTRALIA - TASMANIA - Tasman Peninsula - O'Hara Bluff - Fish aggregating device off station eastwards

Marine and Safety Tasmania Notice M91(T)/2024

The special light buoy, Fl.Y.3s FAD (43° 05'.32 S 148° 01'.63 E), is off station.

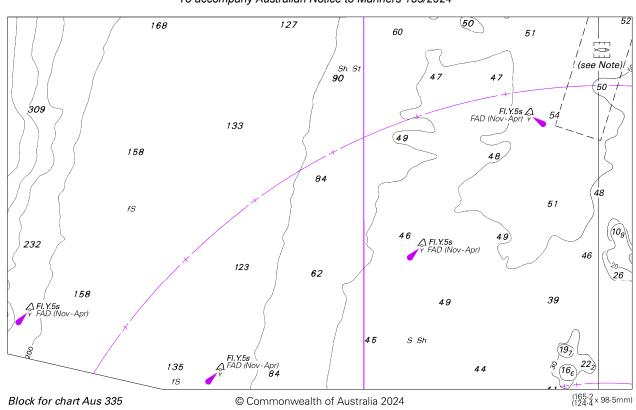
Chart temporarily affected - Aus 796 - Aus 797

П

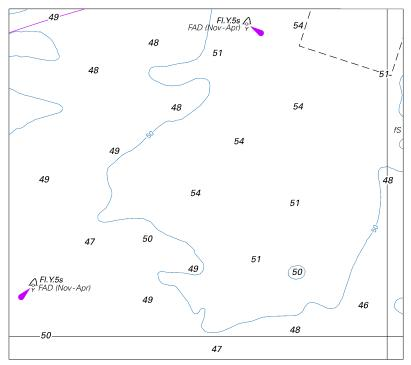
HYDROGRAPHIC REPORTS

NIL

To accompany Australian Notice to Mariners 183/2024



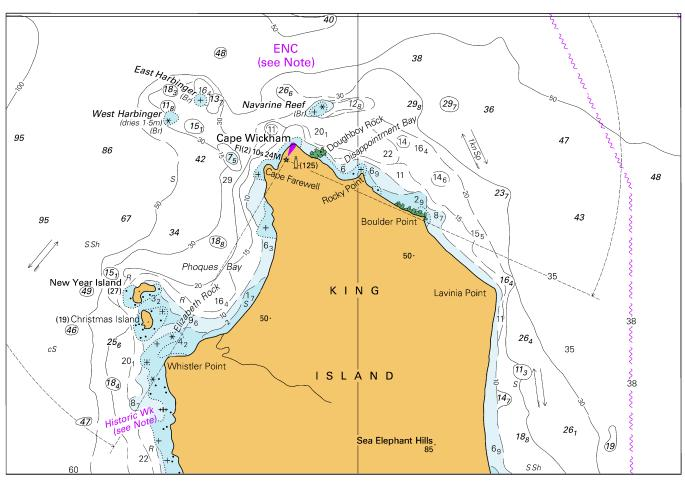
To accompany Australian Notice to Mariners 183/2024



Block for chart Aus 755 © Commonwealth of Australia 2024

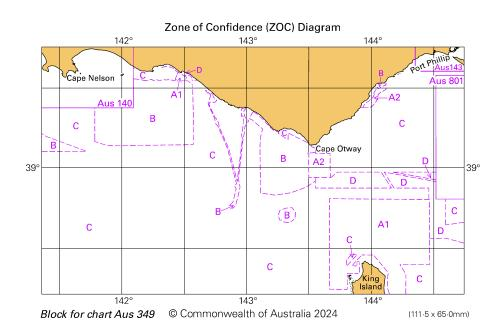
(104·0 x 92·7mm)

To accompany Australian Notice to Mariners 186/2024



Block for chart Aus 349 © Commonwealth of Australia 2024 (178-7 x 122-6mm)

To accompany Australian Notice to Mariners 186/2024



To accompany Australian Notice to Mariners 186/2024

